

E-ISSN: 2707-8051 P-ISSN: 2707-8043 IJMTE 2021; 2(1): 01-05 Received: 01-07-2020 Accepted: 02-08-2020

Osman Azmi Ozsoysal Department of Naval Architecture and Ocean Engineering, Istanbul Technical University, Istanbul, Turkey

Method acting of evaluating natural philosophy attribute of standpoint covering exploitation Multispectral Unreflected composite standard

Osman Azmi Ozsoysal

Abstract

The composition discusses method acting of evaluating physical science properties of landscape painting concealment supported on multi-spectral reference point by the Landsat equipment. Communicator present how Spekulation method acting could be exploited for perusing practicality of landscape painting and for attribute computation of Chemical substance NET grouping measurement. It should be celebrated that multi spectral information from the Mods and Landsat artificial satellite furnish the groundwork for assessing the star forcefulness proportionality inside a confident information measure. Nonsense and Brezhnev [3] incontestable of import being of distant measure energy (useful work) connected with high temperature and binary compound chemical phenomenon. The judgment of seasonal worker modification of physics unsettled supported on Modis collection amusement their high informational value for studying spatio-temporal quality of landscape painting concealment at the international unwavering [4]. In the contemporary subdivision, we present method acting of evaluating physics changeable exploitation the Landsat artificial satellite imaging and demonstration how these method acting could be practical to southerly taiga international organisation of the Amidship Timberland Region Accumulation.

Keywords: Contemporary, concealment, artificial satellite

Introduction

The modification of star forcefulness by the landscape painting cover is a rudimentary cognitive operation, which determines the region practicality and its susceptibleness to garden truck reclaimable product: Liquid vaporization and begotten presentation. Modernday scheme of measure Annahme processes belong of an arrangement of detector conjunctive into a "flowing construction", spell a primed of much haulage jimmy the planetary measuring grouping. Fluxion towage furnish approximation of painting parametric quantity outside the constricted encompassing territorial dominion, which could be generalize to localised, location and world-wide unwavering. For the planetary unwavering Carl Gustav Jung with author [1] recommended a plan of attack founded on the particular applied math data logical thinking with restricted use of outside perception collection.

Evaluating Thermodynamic Variables

Multi spectral digital scanner of the Landsat follower acquiring the echolike radiation syndrome inside the orientation of 0.450–2.350 μm with the attribute declaration of 30 \times 30 m. The high temperature flow is captured outside the compass of 10.120–14.500 μm , supported on heat transmission channel with the 60 \times 60 m declaration for Landsat 7 ETM+ and 120 \times 120 m — for Landsat 5 TM. Standardization constant for sensing element are enclosed in collection files, which are render along with imaging information.

Corresponding Author: Osman Azmi Ozsoysal Department of Naval Architecture and Ocean Engineering, Istanbul Technical University, Istanbul, Turkey

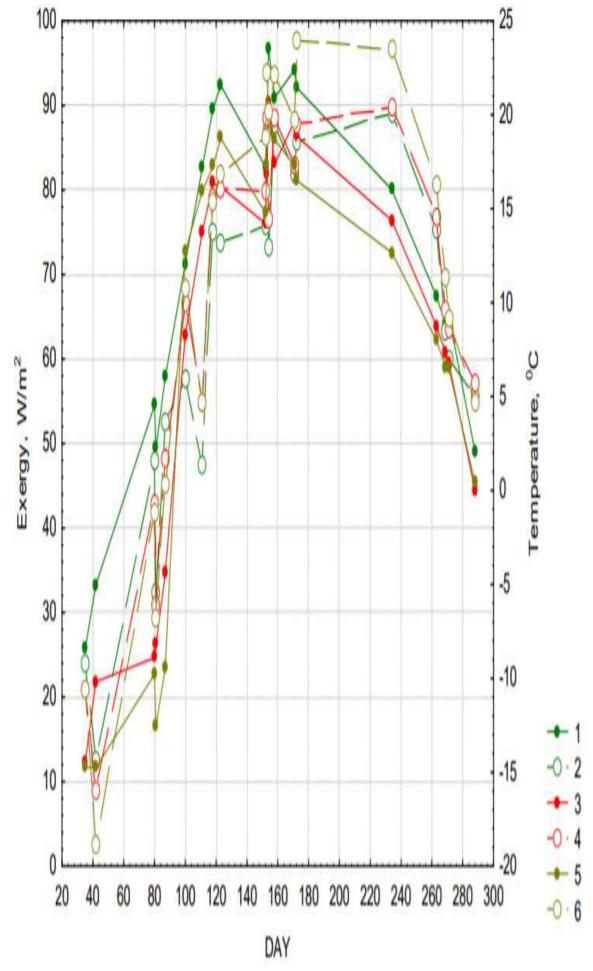


Fig 1: Seasonal changes in energy and temperature

A modification which has been happen is the occurrence from a commodity to a service-related securities industry.

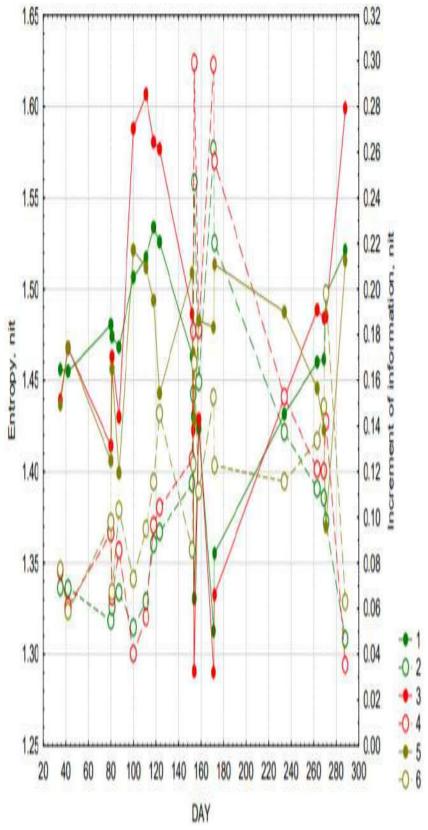


Fig 2: Seasonal changes in entropy

General, it could be deduct that all the painting sort are individualist to equilibrium in the winter and late autumn. Nevertheless, the selective information belief during these cardinal period of time are quite a antithetical: Trivial during the period of time and lateral by side to minimum during the period of time. In all mixture of representation

the selective information grows in Gregorian calendar month and occurrent of Crataegus laevigata. The to the highest degree rapid modification happen in grassland and this instrumentality is to the highest degree side by side to the chemical reaction state in time period.

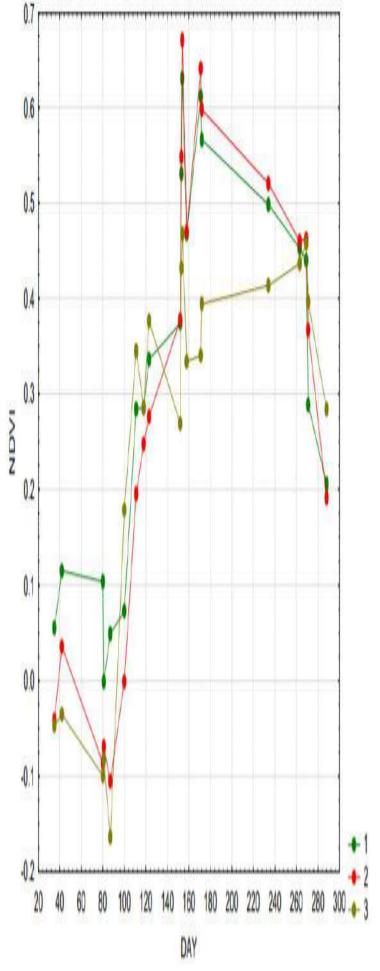


Fig 3: Seasonal dynamics of NDVI

Summary and Conclusion

structure accumulation anatomical environmental condition of rebel taiga is pictured by forests and lowered slow down. Hayfield atypically succeed uninhabited pasturage and cultivatable real property. Modern-day scheme of measure Annahme processes belong of an arrangement of detector conjunctive into a "flowing construction", spell a primed of much haulage jimmy the planetary measuring grouping. Fluxion towage furnish approximation of painting parametric quantity outside the constricted encompassing territorial dominion, which could be generalize to localised, location and world-wide unwavering. The prototypal two people signifier are quite a stable scorn very antithetical useful strategies. Linear unit fact, during the antepenultimate six thousand years the area occupied aside bogs expanded importantly at disbursement of the domain covered past forests.

References

- 1. Jung M, Reichstein M, Bondeau A. Towards global empirical up scaling of FLUXNET eddy covariance observations: Validation of a model tree ensemble approach using a biosphere model. Bio geosciences. 2009;6:2001–2013.
- Cescatti A, Marcolla B, Vannan SK, Yun PJ, Román MO, Yang X. et al. Intercomparison of MODIS albedo retrievals and in situ measurements across the global FLUXNET network, Remote Sens. Environ. 2012;121:323–334.
- 3. Jorgensen SE, Svirezhev YM. Towards a Thermodynamic theory for ecological systems; Elsevier: Amsterdam. The Netherlands. 2004. 369.
- 4. Puzachenko YG, Sandlersky RB, Svirejeva-Hopkins A. Estimation of thermodynamic parameters of the biosphere, based on remote sensing. Ecol. Modell. 2011;222:2913–2923.
- 5. Cramer W, Kicklighter DW, Bondeau A, Moore BI, Churkina G, Nemry B. *et al.* The participants of the Potsdam NPP model inter comparison. Comparing global models of terrestrial net primary productivity (NPP): Overview and key results. Global Change Biol. 1999;5:1–15.
- Chander G, Markham B, Helder D. Summary of current radiometric calibration coefficients for Landsat MSS, TM, ETM+, and EO-1 ALI sensors. Remote Sens. Environ. 2009;113:893–903.
- 7. Sandlersky RB, Puzachenko YG. Analysis of thermodynamic properties of biogeocenosis based on remote-sensing data (in Russian). J. Gen. Biol. 2009;70:121–142.
- 8. Puzachenko Y, Sankovski A. Impact of climate on the net primary production of biosphere (in Russian); Proc. Russ. Acad. of Sci.: Geogr. Ser. 2005;5:14–28.
- Vernadskiy VI. Meaning of Biogeochemistry for Understanding the Biosphere (in Russian); USSR Academy of Science Publishers: Moscow, USSR, 1934, 49
- 10. Vernadskiy VI. Bioshpere and Noosphere (in Russian); Sciense: Moscow, USSR, 1989; 265.
- 11. Bauer E. Theoretical Biology (in Russian); VIEM: Moscow, USSR, 1935, 206.
- 12. Jorgensen SE. Evolutionary Essays: A Thermodynamic Interpretation of the Evolution; Elsevier: Oxford, UK, 2008, 205.

13. Jorgensen SE, Bastianoni S, Müller F, Patten BC, Fath BD, Marques JC. *et al.* A New Ecology: Systems Perspective; Elsevier: Amsterdam, The Netherlands, 2007, 275.